

Final Report: New Lenape Ridge Segment and SRT Reroute

Prepared for:

Department of Environmental Conservation, New York

Huckleberry Ridge State Forest

Prepared by:

New York-New Jersey Trail Conference

July 2015





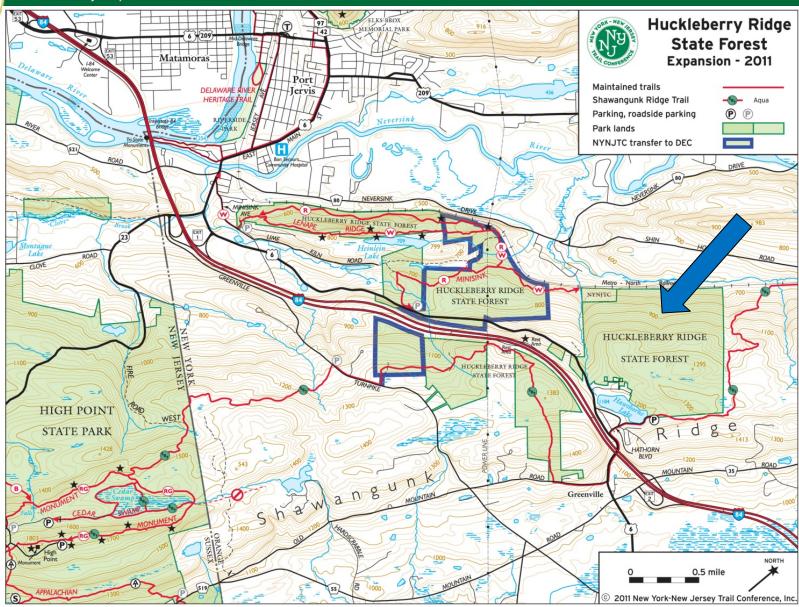
Pilot Crew

- This crew, funded through a generous grant from REI, was the Trail Conference's first Conservation Corps Spike Crew.
- Each week, a spike camp was set up in the woods and the crew would hike to the work site. The crew lived in tents, cooked under a kitchen tarp, used their food bucket as a seat and did a lot of manual labor.
- Members of the crew worked in all-weather including heat and extreme rain.

Location of Worksite

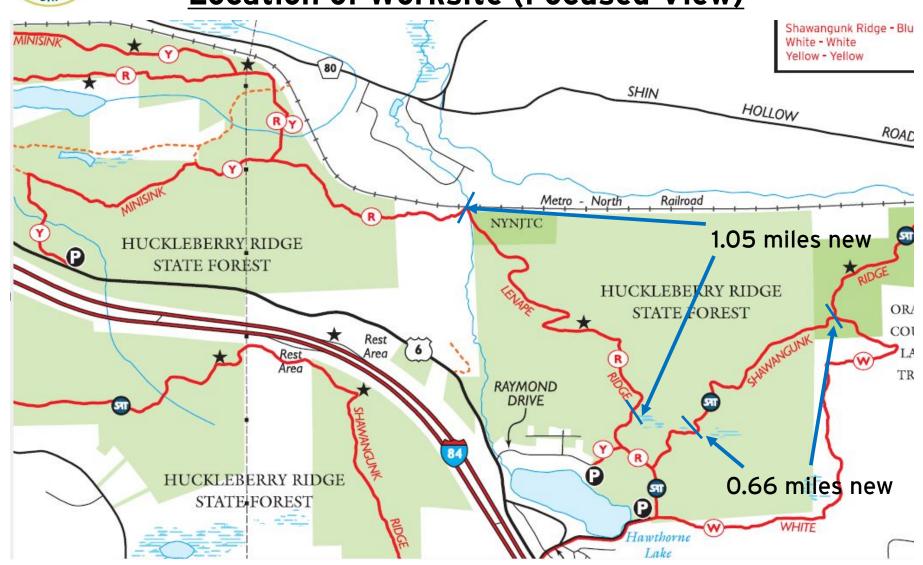


Connecting People with Nature since 1920



Connecting People with Nature since 1920

Location of Worksite (Focused View)





Project Summary

The primary goals of these trail connections were to 1. Give locals, visitors, and hikers arriving at the Port Jervis train station access to the southernmost part of the Shawangunk Ridge Trail (SRT) and the Long Path, and 2. Move the SRT off private property and provide a loop near Hawthorne Lake.

Through extensive corridor clearing, side-hilling, and stone work, hikers can now enjoy a woodland walk that overlooks the local rural area surrounding Port Jervis.

The trail itself is a moderate- to strenuous-level trail. At the highest point of the ridge there are panoramic views of the Catskills that border Pennsylvania and New Jersey.





- 1. A new connection from the new parking lot on Raymond Drive to the Lenape trail at the railroad: 1.34 miles (1.05 miles new)
- 2. A new SRT segment from the new Lenape segment fork to the existing SRT: 0.95 miles (0.66 miles new)



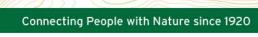
Volunteer Achievements





Construction Achievements





25 Stepping Stones and Step Rocks






Before After



8,970 Feet of Corridor Clearing





Before After



393 feet of Side-hilling/Bench Cutting





Connecting People with Nature since 1920











